

This document constitutes divisional Special Operations Order as defined by Chapter 10 of IVAO Special Operations Regulations; compliance with this divisional SO Order is mandatory when operating within the concerned division. Refer to SO Regulations available at <a href="http://sod.ivao.aero/regulations">http://sod.ivao.aero/regulations</a>.

## **Item 1. Divisional Special Operations Order for: CANADA**

# Item 2. Operational restrictions and mandatory procedures for Special Operations flights

-Supersonic flights:

A) Civilian aviation:

As stipulated in the Canadian DORS, no civilian aircraft are allowed to fly over at or mach 1, over the Canadian airspace. The only exception is the Concorde. Pilots using the Concorde for commercial flights or airline flights are allowed to use it as indicated in the aircraft manual.

#### B) Military flights:

All military flights are allowed to fly at or above mach 1 at or above FL300. Below FL300, supersonic flights are not allowed, excepted in segregated airspaces made for it.

#### -Low altitude flights:

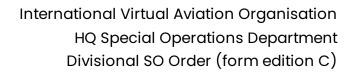
Low altitude flights (below 10000FT) faster the 250 knots are allowed in segregated airspaces designated for that only.

All pilots and SOGS from a foreign division must have a clearance from the IVAO CA HQ or the CA SOC prior to perform any kind of special operations over Canadian territory.

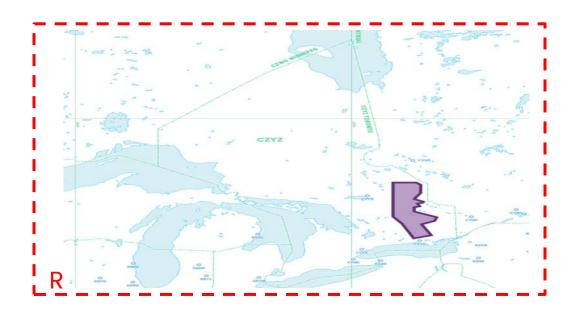


# Item 2. Special Areas for use by SO flights

Area Type, Activity, and Identification	Conditions of Use	Lateral Limits	Vertical Limits	Activation Details
ALGONQUIN MOA	Low level cargo flights  MAX 349  Knots	N44440000 W07803'0000 N44580000 W078100000 N45200000 W078°30'00.00 N47000000 W078300000 thence easterly along latitude N47000000 W077400000 N46540000 W077300000 N46300000 W077300000 N46120000 W077440000 N46040204 W077240515 thence counter-clockwise along the arc of a circle of 2.5 miles radius centred on N46020000 W077220000 N46010600 W077220000 N46002300 W077281100 N46004000 W077301000 N45584500 W077370000 N45584500 W077370000 N45473000 W0773440000 N45350000 W077440000 N45350000 W077440000 N45180000 W0776550000 N45070000 W077000000 N45070000 W077000000 N44234993 W077065385 N44170400 W077364600 to N44141787 W077445876 to N44440000 W078030000 the point of beginning.	GND to 6000FT	PERMANENT



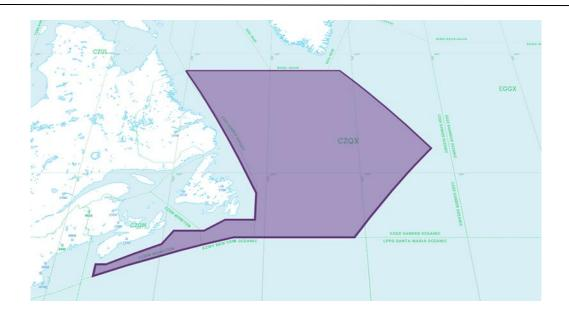






Area Type, Activity, and Identification	Conditions of use	Lateral Limits	Vertical Limits	Activation Details
ELK MOA	MARITIME	N43000000 W066000000	GND	PERMANENT
	SURVEILLANCE  LOW ALTITUDE JET  LOOPS	thence easterly along latitude N43000000 to N43000000 W065000000 to N44300000 W060000000 to N45300000 W059000000	FL050	
	MAX 599 KNOTS	thence easterly along latitude		





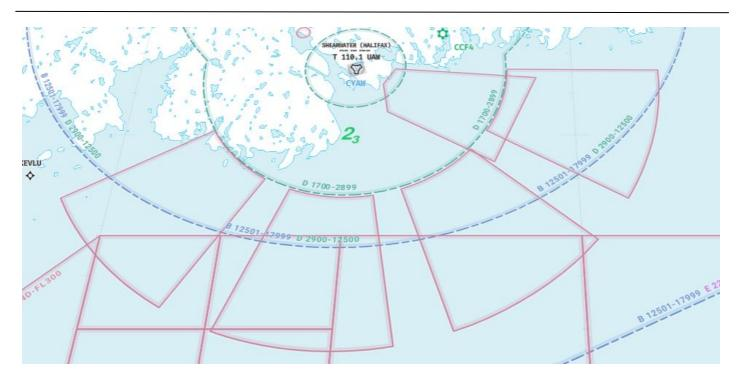


Area Type, Activity, and Identification	Conditions of use	Lateral Limits	Vertical Limits	Activation Details
SHEARWATER MOA DIP SECTOR 1	Military helicopter training area 1	N44375739 W063085949 to N44375160 W062475917 thence clockwise along the arc of a circle of 30 miles radius centred on N44375933 W063295984 (Shearwater, NS - TACAN) to N44225358 W062534618 to N44302790 W063115068 thence counter-clockwise along the arc of a circle of 15 miles radius centred on N44375933 W063295984 (Shearwater, NS - TACAN) to N44375739 W063085949 point of beginning	GND 500 FT	PERMANENT
SHEARWATER MOA DIP SECTOR 2	Military helicopter training area 2	The airspace within the area bounded by a line beginning at: N44281970 W063135701 to N44183782 W062575946 thence clockwise along the arc of a circle of 30 miles radius centred on N44375933 W063295984 (Shearwater, NS - TACAN) to N44094699 W063154459 to N44235340 W063225050 thence counter-clockwise along the arc of a circle of 15 miles radius centred on N44375933 W063295984 (Shearwater, NS - TACAN) to N44281970 W063135701 point of beginning	GND 500 FT	PERMAMENT



SHEARWATER MOA	Military helicopter		GND	PERMANENT
DIP SECTOR 3	training area 3	The airspace within the area		
		bounded by a line beginning at:	500 FT	
		N44231296 W063262190 to		
		N44082644 W063224578		
		thence clockwise along the arc of		
		a circle of		
		30 miles radius centred on		
		N44375933 W063295984		
		(Shearwater, NS - TACAN) to		
		N44094699 W063441510 to		
		N44235340 W063370918		
		thence counter-clockwise along		
		the arc of a circle of		
		15 miles radius centred on		
		N44375933 W063295984		
		(Shearwater, NS - TACAN) to		
		N44231296 W063262190 point of		
		beginning		
SHEARWATER	Military helicopter	N44245944 W063402769 to	GND	PERMANENT
DIP SECTOR 3	training area 4	N44115857 W063505092		
		thence clockwise along the arc of	500 FT	
		a circle of	00011	
		30 miles radius centred on		
		N44375933 W063295984		
		(Shearwater, NS - TACAN) to		
		N44225358 W064061351 to		
		N44302790 W063480901		
		thence counter-clockwise along		
		the arc of a circle of		
		15 miles radius centred on		
		N44375933 W063295984		
		(Shearwater, NS - TACAN) to		
		N44245944 W063402769 point of		
		beginning		





It's the four areas north of shearwater connected to the circle.

The others segregated airspaces for military uses are listed in the designated airspaces handbook.

These other zones should be included soon here in this Special operation orders or in a related document for IVAO pilot use.



# Item 3. Controlling military units and other SO units other than civil ATS

COLD LAKE

**EDMONTON FIR** 

ID	Call Sign	Frequency	FRA	GCA	Notes
CYOD_ATIS	Cold Lake/Group Captain R.W. McNair ATIS	118.250		**	**
CYOD_DEL	Cold Lake Delivery	120.600	AS2	**	**
CYOD_GND	Cold Lake Ground	121.900	AS2	**	**
CYOD_TWR	Cold Lake Tower	126.200	AS3	**	**
CYOD_APP	Cold Lake Arrival	124.500	APC	**	**

#### **GANDER**

GANDER DOMESTIC FIR

ID	Call Sign	Frequency	FRA	GCA	Notes
CYQX_ATIS	Gander	124.800	**	**	**
	international ATIS				
CYQX_GND	Gander Ground	121.900	AS2	**	**
CYQX_TWR	Gander Tower	118.100	AS3	**	**
CYQX_APP	Gander arrivals	128.500	APC	**	**



#### GOOSE BAY

#### GANDER DOMIESTIC FIR

ID	Call Sign	Frequency	FRA	GCA	Notes
CYYR_ATIS	Goose bay ATIS	128.100	**	**	**
CYYR_DEL	Goose Bay	118.100	AS2	**	**
	Clearance Delivery				
CYYR_GND	Goose Bay Ground	121.900	AS2	**	**
CYYR_TWR	Goose Bay Tower	119.100	AS3	**	**
CYYR_APP	Goose Bay	119.500	APC	**	**
	Terminal				

#### **GREENWOOD**

#### MONCTON FIR

ID	Call Sign	Frequency	FRA	GCA	Notes
CYZX_ATIS	Greenwood ATIS	128.850	**	**	**
CYZX_DEL	Greenwood	128.025	AS2	**	**
	Clearance				
CYZX_GND	Greenwood	133.750	AS2	**	**
	ground				
CYZX_TWR	Greenwood Tower	119.500	AS3	**	**
CYZX_APP	Greenwood	120.600	APC	**	**
	terminal				

#### **TRENTON**

#### TORONTO FIR

ID	Call Sign	Frequency	FRA	GCA	Notes
CYTR_ATS	Trenton ATIS	128.400	**	**	**
CYTR_GND	Trenton Ground	121.900	AS2	**	**
CYTR_TWR	Trenton Tower	128.700	AS3	**	**
CYTR_APP	Trenton arrival	128.400	APC	**	**

#### **BAGOTVILLE**

#### MONTREAL FIR

ID	Call Sign	Frequency	FRA	GCA	Notes
CYBG_ATIS	Bagotville ATIS	124.200	**	**	**
CYBG_GND	Bagotville Ground	121.700	AS2	**	**
CYBG_TWR	Bagotville Tower	126.200	AS3	**	**
CYBG_APP	Bagotville Terminal	127.200	APC	**	**

## MOOSE JAW

#### WINNIPEG FIR

ID	Call Sign	Frequency	FRA	GCA	Notes
CYMJ_ATIS	Moose Jaw/Air	131.300	**	**	**
	Vice Marshal C.M.				
	McEwen ATIS				
CYMJ_DEL	Moose Jaw	135.300	AS2	**	**
	Clearance Delivery				
CYMJ_GND	Moose Jaw ground	121.800	AS2	**	**
CYMJ_TWR	Moose Jaw Tower	126.200	AS3	**	**
CYMJ_APP	Moose Jaw arrival	119.000	APC	**	**

#### COMOX

#### VANCOUVER FIR

ID	Call Sign	Frequency	FRA	GCA	Notes
CYQQ_ATIS	Comox ATIS	118.600	**	**	**
CYQQ_GND	Comox Ground	119.750	AS2	**	**
CYQQ_TWR	Comox Tower	126.200	AS3	**	**
CYQQ_DEP	Comox Departure	123.700	APC	**	INACTIVE
CYMJ_APP	Comox Arrival	134.100	APC	**	**



#### WINNIPEG

#### WINNIPEG FIR

ID	Call Sign	Frequency	FRA	GCA	Notes
CYWG_ATIS	Winnipeg ATIS	120200	**	**	**
CYWG_DEL	Winnipeg	121.300	AS2	**	**
	Clearance				
CYWG_GND	Winnipeg Ground	121.900	AS2	**	**
CYWG_TWR	Winnipeg Tower	118.300	AS3	**	**
CYWG_APP	Winnipeg	119.500	APC	**	**
	Approach				

#### Other Positions - \*\*

Comox and Winnipeg are to be listed soon.

#### Item 4. Divisional manual on controlling military units and other SO units

Under development

## Item 5. IVAO members registered elsewhere authorised to perform SO flights

IVAO users of other divisions than IVAO Canada must ask a clearance to the Canadian Director, the Canadian Assistant director, the Special operation coordinator or the Special Operation Assistant Coordinator to be allowed special operation flights over the canadian airspace before to do it and read the special operation order.

Note. It is permissible for IVAO members to perform SO flights that constitute participation in international SO events, international SO tours, or divisional SO tours without authorisation of any division.

## Item 6. SOGs registered elsewhere authorised to perform SO flights

EBRAD Spec ops: Interceptions, humanitarian assistance, cargo and personal transportation, hurricane hunting, search and rescue, dogfight (targeting only) and patrolling.

Note. It is permissible for SOGs to perform SO flights that constitute participation in international SO events, international SO tours, or divisional SO tours without authorisation of any division.

# **Item 7. SO—related Letters of Agreements**

None

#### Item 8. Links to additional information

https://wiki.ivao.aero/t/military

- END OF DIVISIONAL SO ORDER -